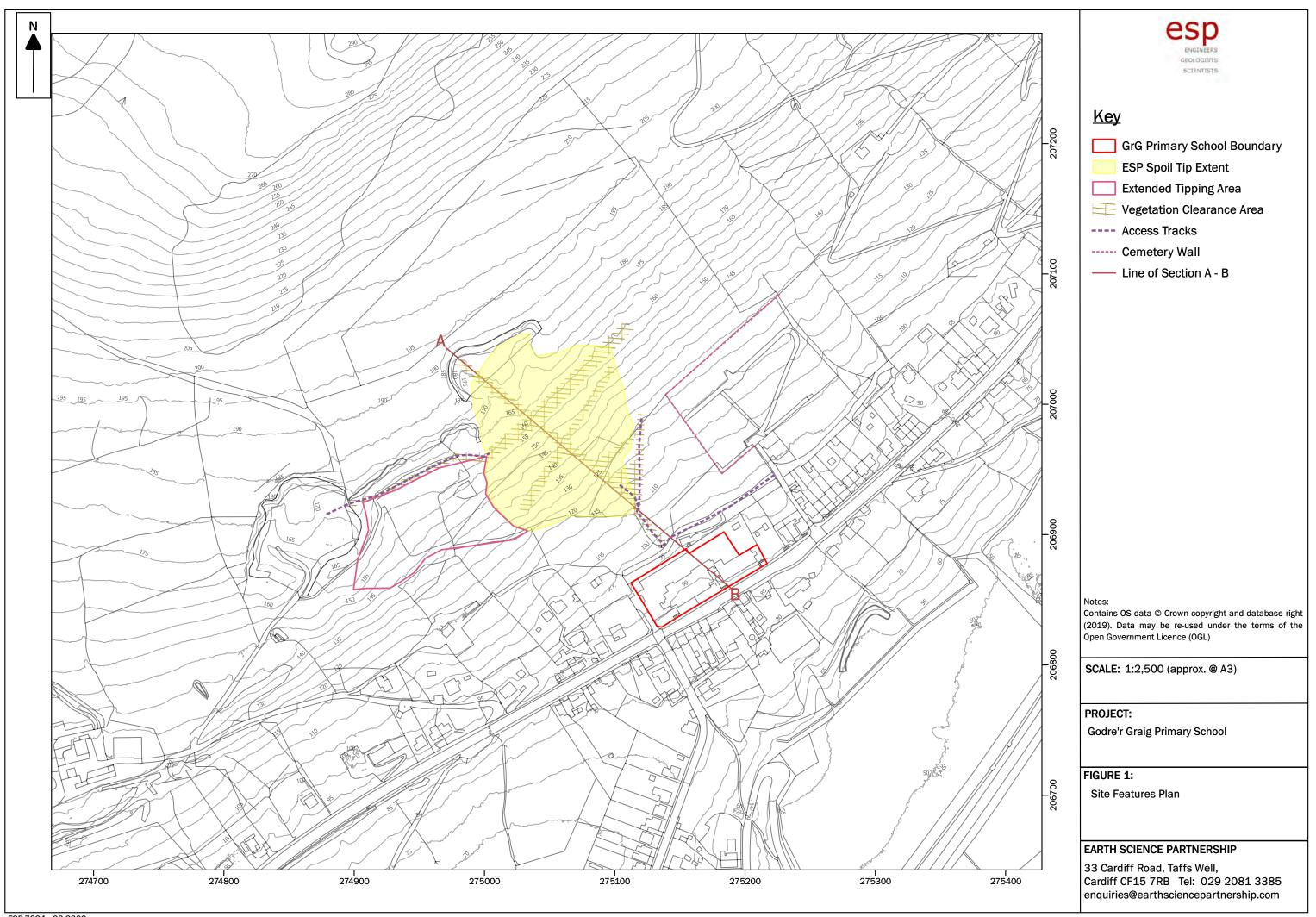
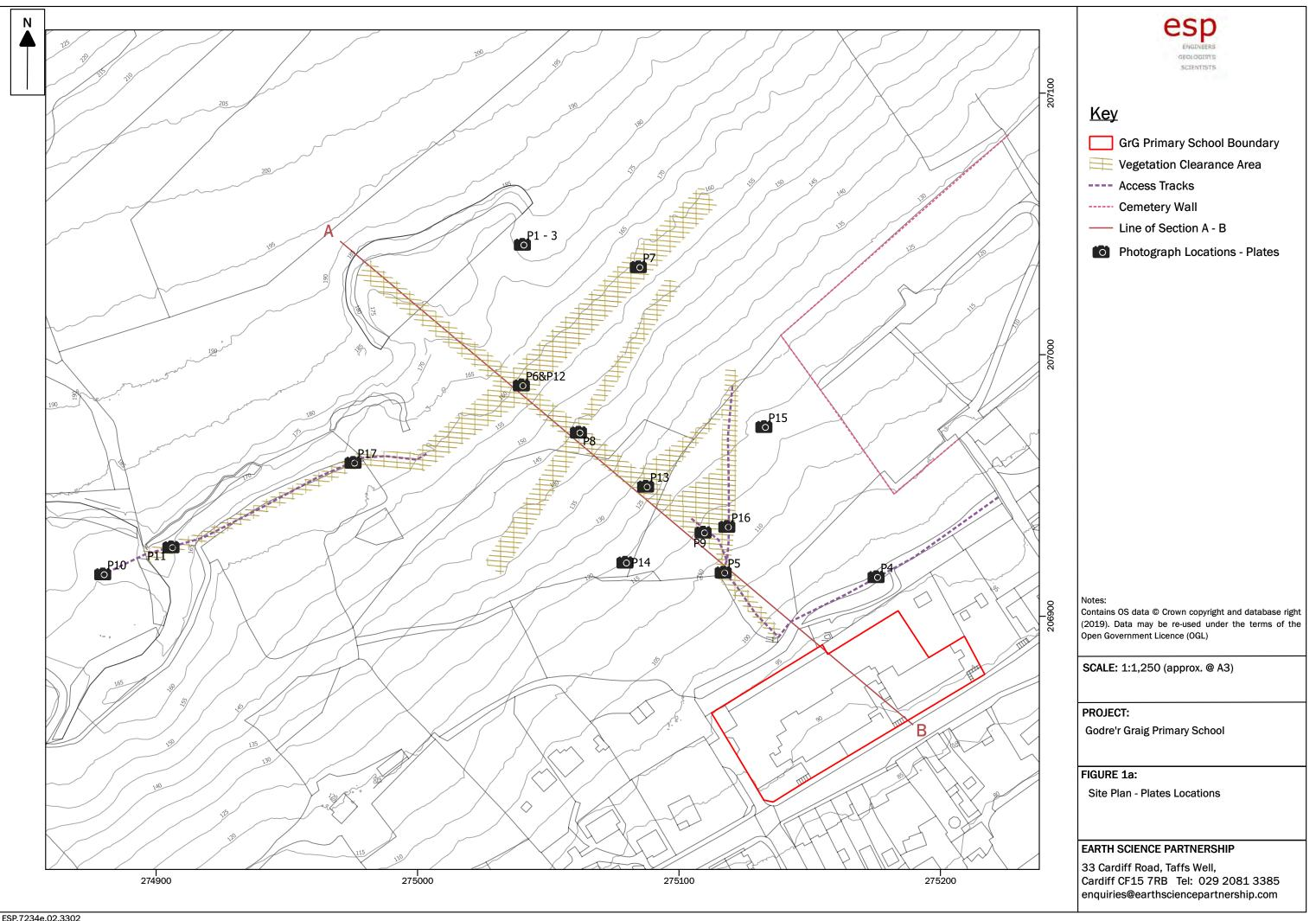
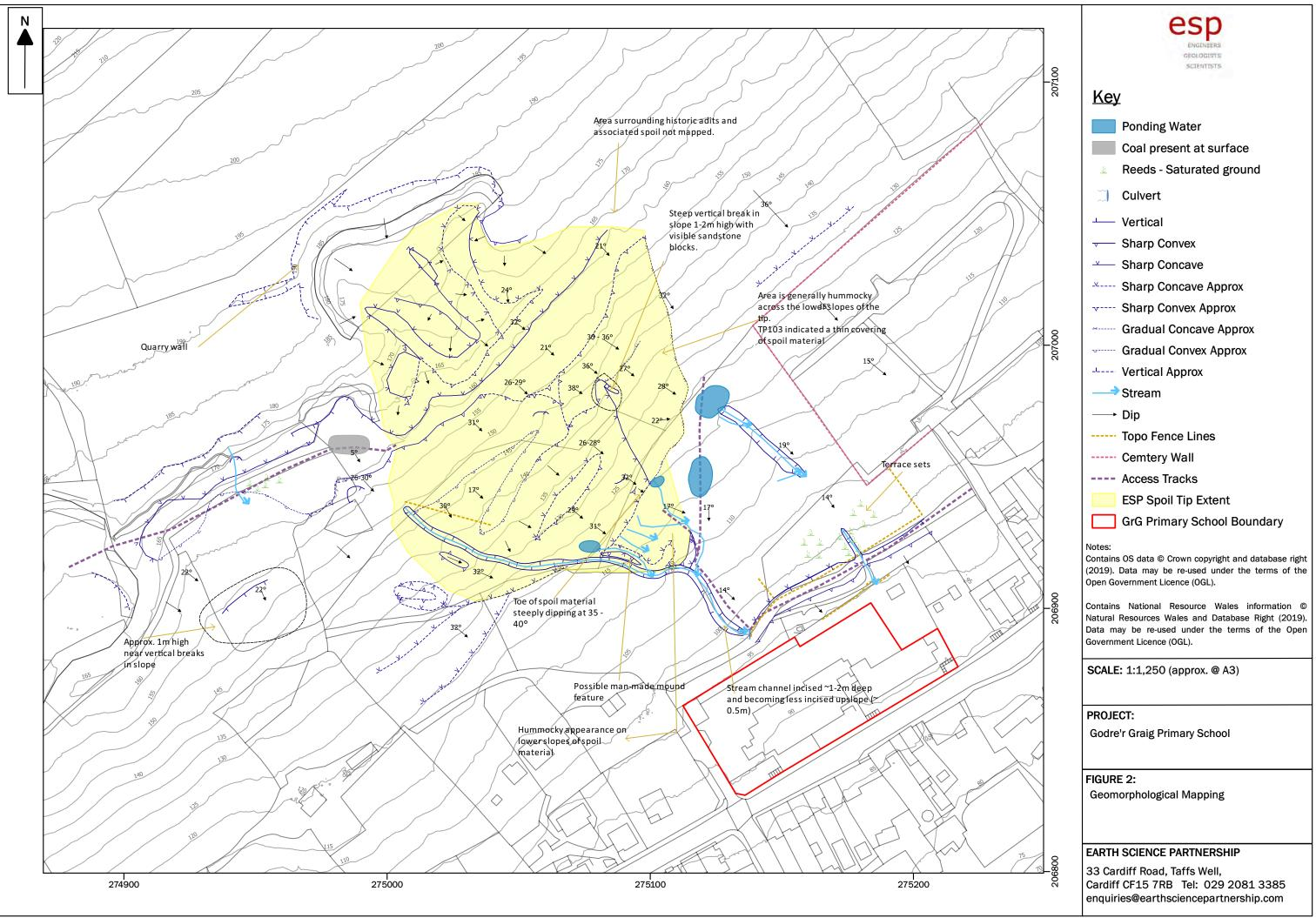
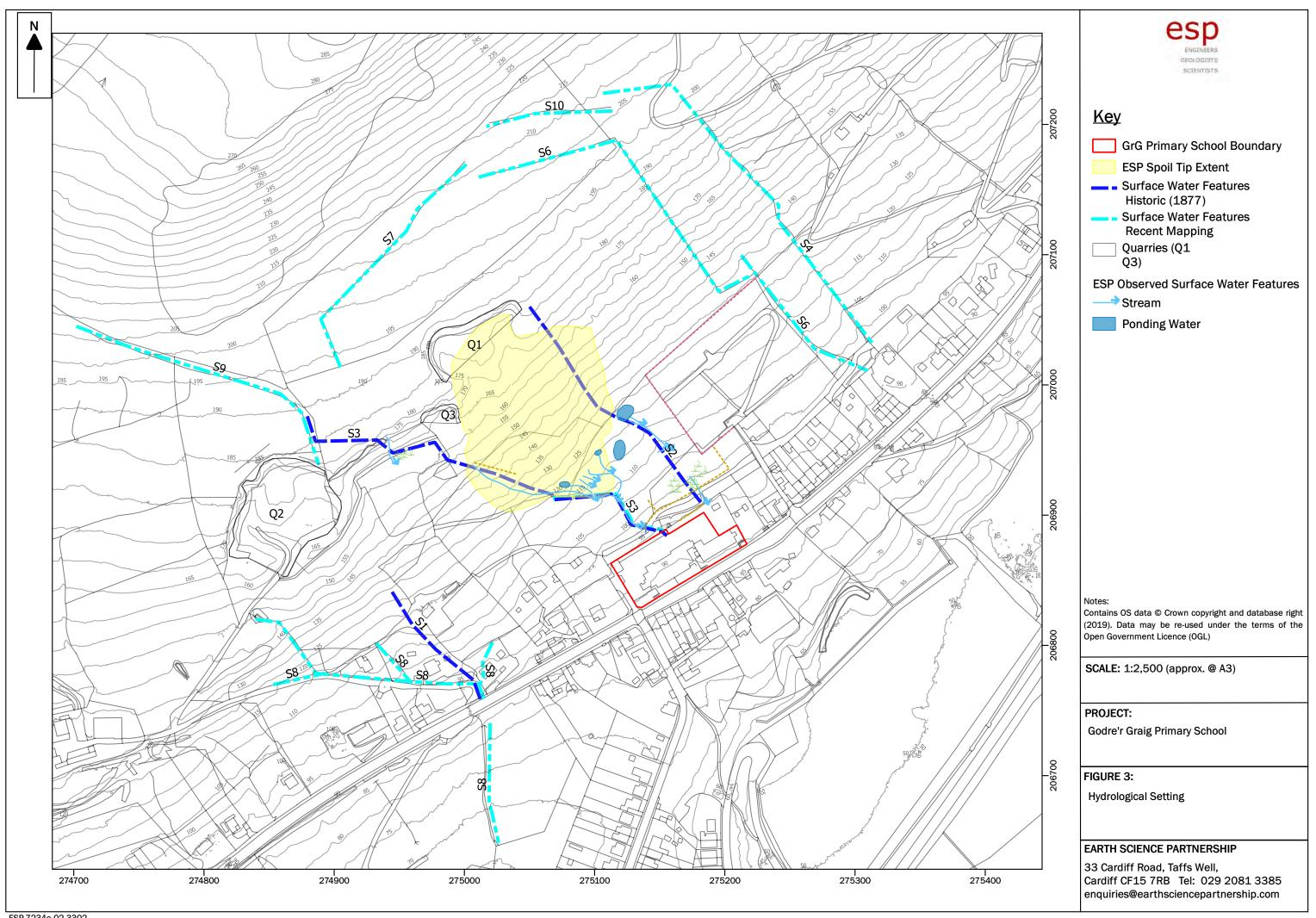
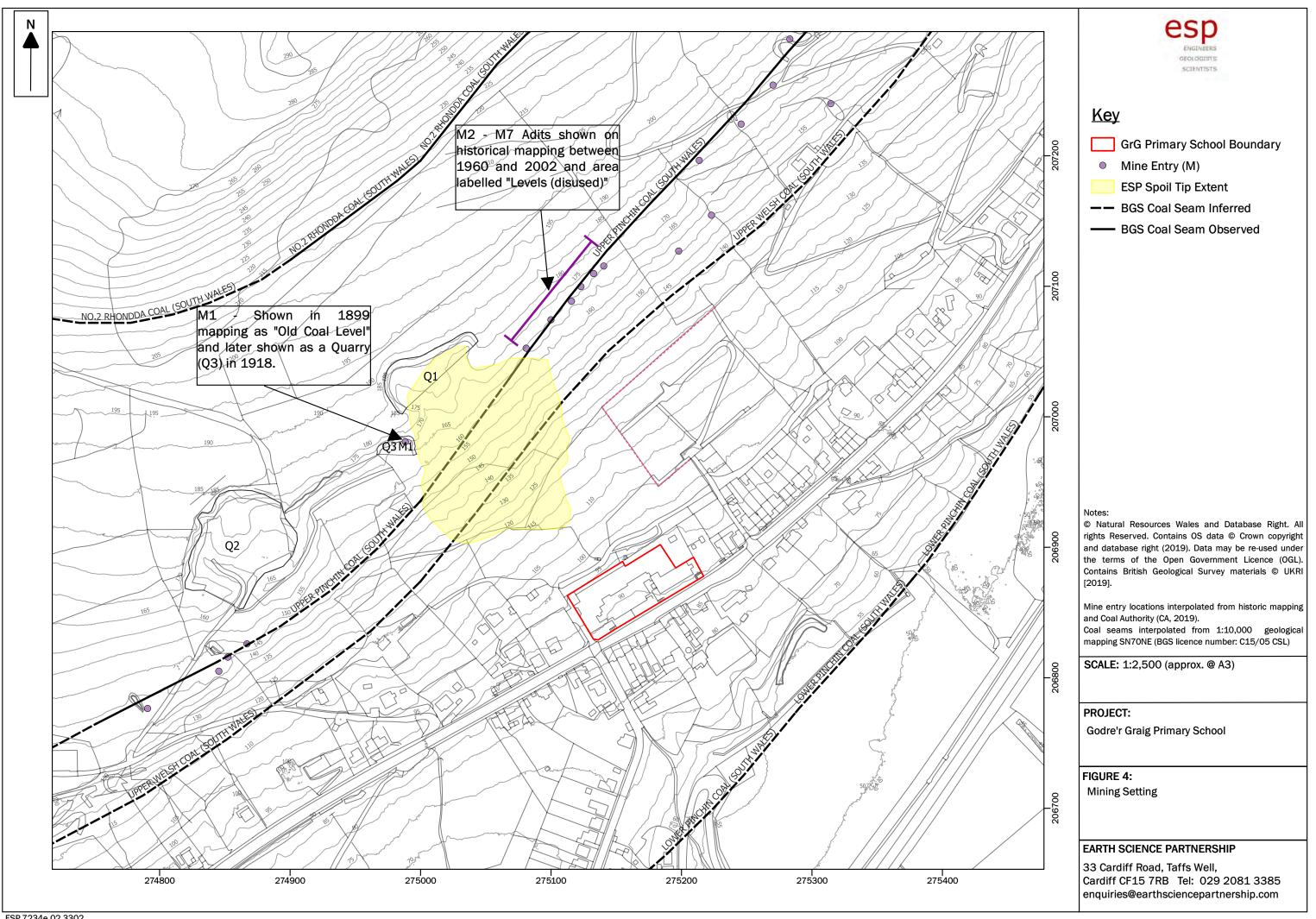
FIGURES

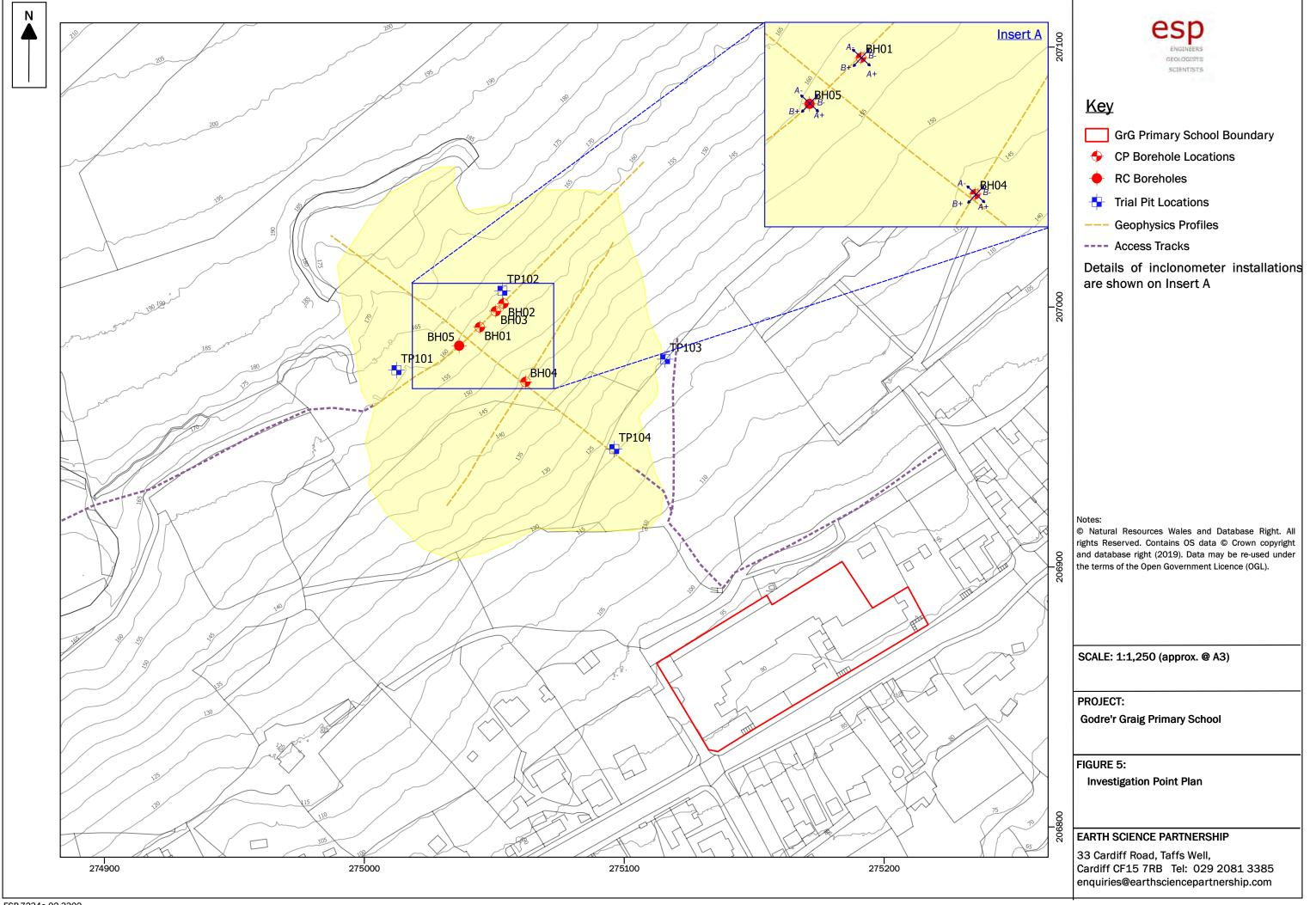


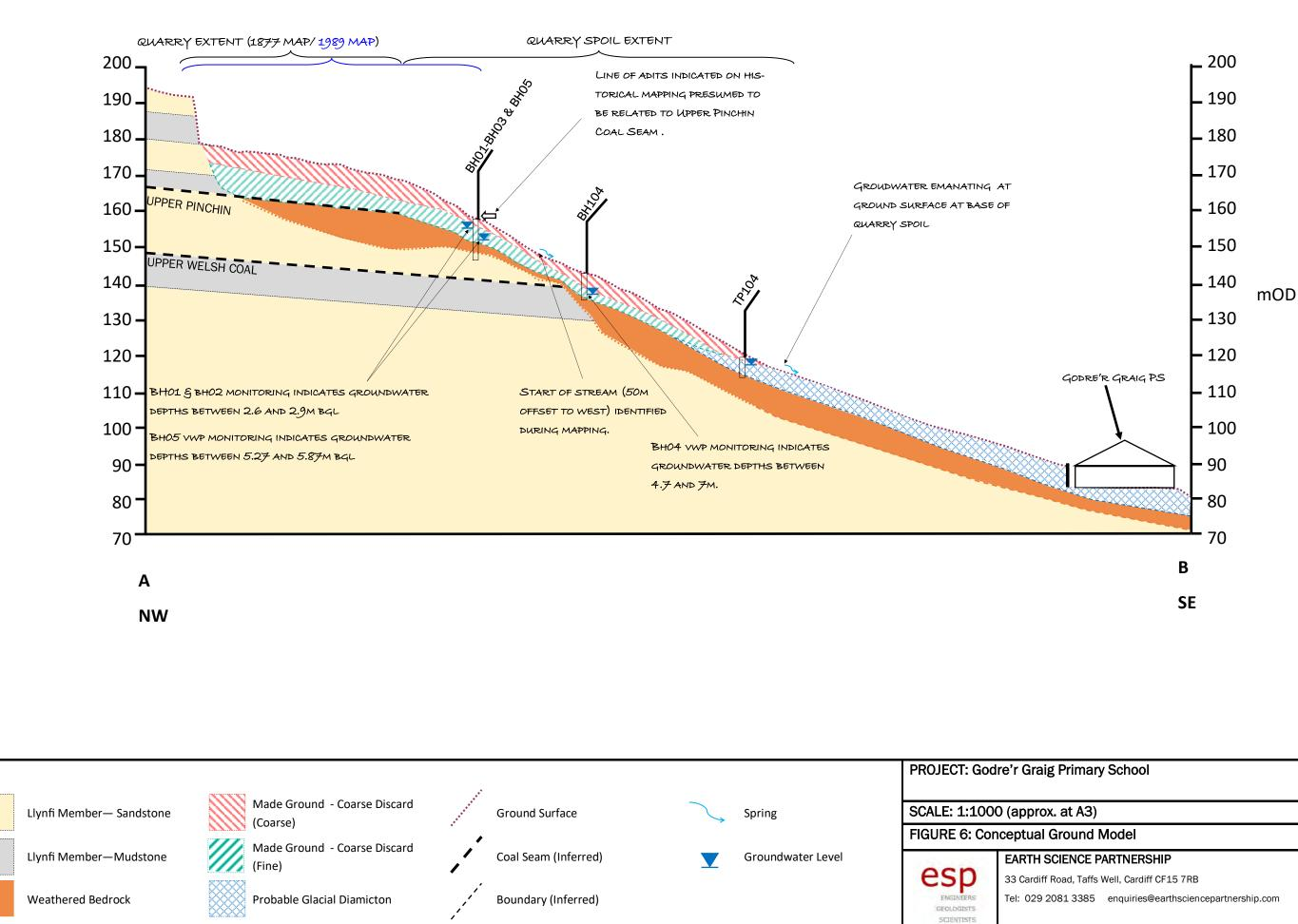












Key

PLATES



Plate 1: General overview of Quarry Spoil Tip looking towards the south.



Plate 2: General overview of quarry (Q1) towards the western flank with quarry spoil mound in the foreground.





Plate 3: Eastern flank of the quarry (Q1) looking towards the northeast.



PROJECT: GODRE'R GRAIG PRIMARY SCHOOL

PLATES



EARTH SCIENCE PARTNERSHIP 33 Cardiff Road, Taffs Well, Cardiff CF15 7RB

Tel: 029 2081 3385 enquiries@earthsciencepartnership.com



Plate 5: Looking towards the south along access to lower slopes.



Plate 6: Looking downslope towards the south, vegetation clearance of survey line.

	line.		
PROJECT:	GODRE'R GRAIG PRIMARY SCHOOL		
PLATES			
121212	EARTH SCIENCE PARTNERSHIP		
esp	33 Cardiff Road, Taff's Well, Cardiff CF15 7RB Tel: 029 2081 3385		
	enquiries@earthsciencepartnership.com		



Plate 7: Looking towards the west across area of vegetation clearance on the upper survey line (perpendicular to slope).



Plate 8: Looking towards the west across area of vegetation clearance on mid-slope survey line (perpendicular to slope). Cobbles and boulders visible on site surface in foreground. Location of BH04.





Plate 9: Looking upslope towards the north across area of vegetation clearance at base of slope.



Plate 10: Overview of access track through former Cwar Pen-twyn Quarry (Q2), looking towards the west.

PROJECT: GODRE'R GRAIG PRIMARY SCHOOL

PLATES



EARTH SCIENCE PARTNERSHIP 33 Cardiff Road, Taffs Well, Cardiff CF15 7RB Tel: 029 2081 3385 enquiries@earthsciencepartnership.com



Plate 11: Overview of access track beyond former Cwar Pen-twyn Quarry, looking towards the west.



Plate 12: Overview of access track to area of site investigation and upper survey line (perpendicular to slope), looking towards the west.

PROJECT:	GODRE'R GRAIG PRIMARY SCHOOL
	PLATES
esp	EARTH SCIENCE PARTNERSHIP 33 Cardiff Road, Taffs Well, Cardiff CF15 7RB Tel: 029 2081 3385 enquiries@earthsciencepartnership.com



Plate 13: Quarry spoil cobbles and boulders visible on ground surface.



Plate 14: Looking downslope towards the south, potentially anthropogenically modified mound, approximate edges indicated by red dashed line.

PROJECT:	GODRE'R GRAIG PRIMARY SCHOOL		
PLATES			
esp	EARTH SCIENCE PARTNERSHIP 33 Cardiff Road, Taff's Well, Cardiff CF15 7RB Tel: 029 2081 3385 enquiries@earthsciencepartnership.com		




Plate 15: Stream 2 identified on site, no further evidence of stream up slope. Looking towards the northwest.

Plate 16: Looking downslope to the west, saturated ground with streams flowing from base of spoil

tip. PROJECT: GODRE'R GRAIG PRIMARY SCHOOL PLATES EARTH SCIENCE PARTNERSHIP esp 33 Cardiff Road, Taff's Well, Cardiff CF15 7RB Tel: 029 2081 3385 enquiries@earthsciencepartnership.com





Plate 17: Coal visible on ground surface along access track, looking towards the northeast. Coal located nearby historic mine entry (M1) and quarry (Q3)

PROJECT:	GODRE'R GRAIG PRIMARY SCHOOL
PLATES	
esp	EARTH SCIENCE PARTNERSHIP 33 Cardiff Road, Taff's Well, Cardiff CF15 7RB Tel: 029 2081 3385 enquiries@earthsciencepartnership.com