

**Site Details:**

GRAIG ROAD, GODRE'R GRAIG,  
SA9 2NY

**Client Ref:** 7234e02\_Godre\_r\_Graig\_PO8543\_BC  
**Report Ref:** ESP-6431559\_LS\_1\_2  
**Grid Ref:** 274577, 207075

**Map Name:** County Series

**Map date:** 1877


**Scale:** 1:2,500

**Printed at:** 1:2,500



Surveyed 1877  
Revised 1877  
Edition N/A  
Copyright N/A  
Levelled N/A

Surveyed 1877  
Revised 1877  
Edition N/A  
Copyright N/A  
Levelled N/A



Surveyed 1877  
Revised 1877  
Edition N/A  
Copyright N/A  
Levelled N/A



Produced by  
Groundsure Insights  
[www.groundsure.com](http://www.groundsure.com)

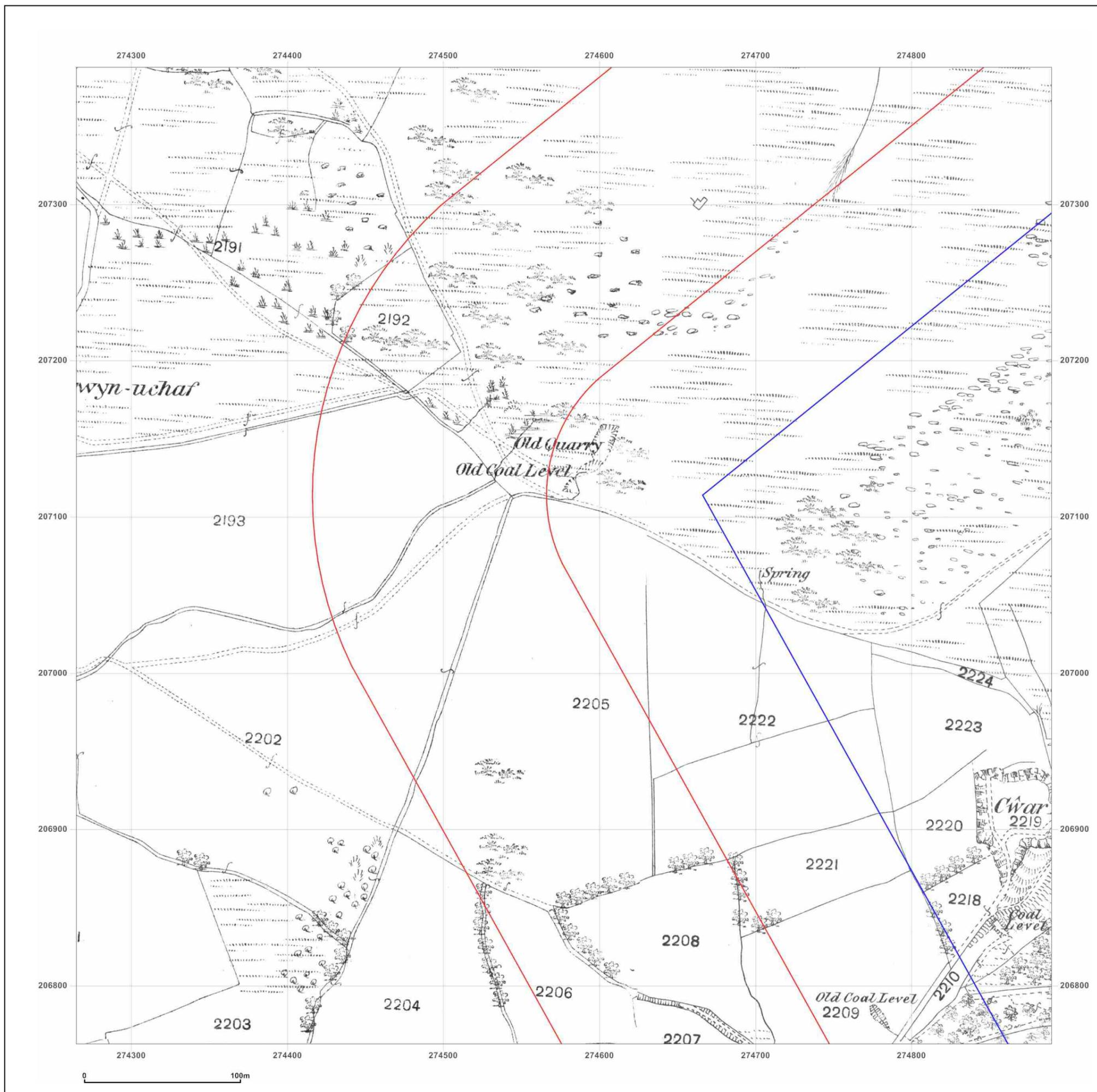


Supplied by:  
<http://www.earthsciencepartnership.co.uk>  
[enquiries@earthsciencepartnership.com](mailto:enquiries@earthsciencepartnership.com)

© Crown copyright and database rights 2018 Ordnance Survey 100035207

Production date: 30 October 2019

Map legend available at:  
[www.groundsure.com/sites/default/files/groundsure\\_legend.pdf](http://www.groundsure.com/sites/default/files/groundsure_legend.pdf)



**Site Details:**

GRAIG ROAD, GODRE'R GRAIG,  
SA9 2NY

**Client Ref:** 7234e02\_Godre\_r\_Graig\_PO8543\_BC  
**Report Ref:** ESP-6431559\_LS\_1\_2  
**Grid Ref:** 274577, 207075

**Map Name:** County Series

**Map date:** 1898-1899

**Scale:** 1:2,500


**Printed at:** 1:2,500



Surveyed 1898  
Revised 1898  
Edition N/A  
Copyright N/A  
Levelled N/A

Surveyed 1899  
Revised 1899  
Edition N/A  
Copyright N/A  
Levelled N/A

Surveyed 1898  
Revised 1898  
Edition N/A  
Copyright N/A  
Levelled N/A



Produced by  
Groundsure Insights  
[www.groundsure.com](http://www.groundsure.com)

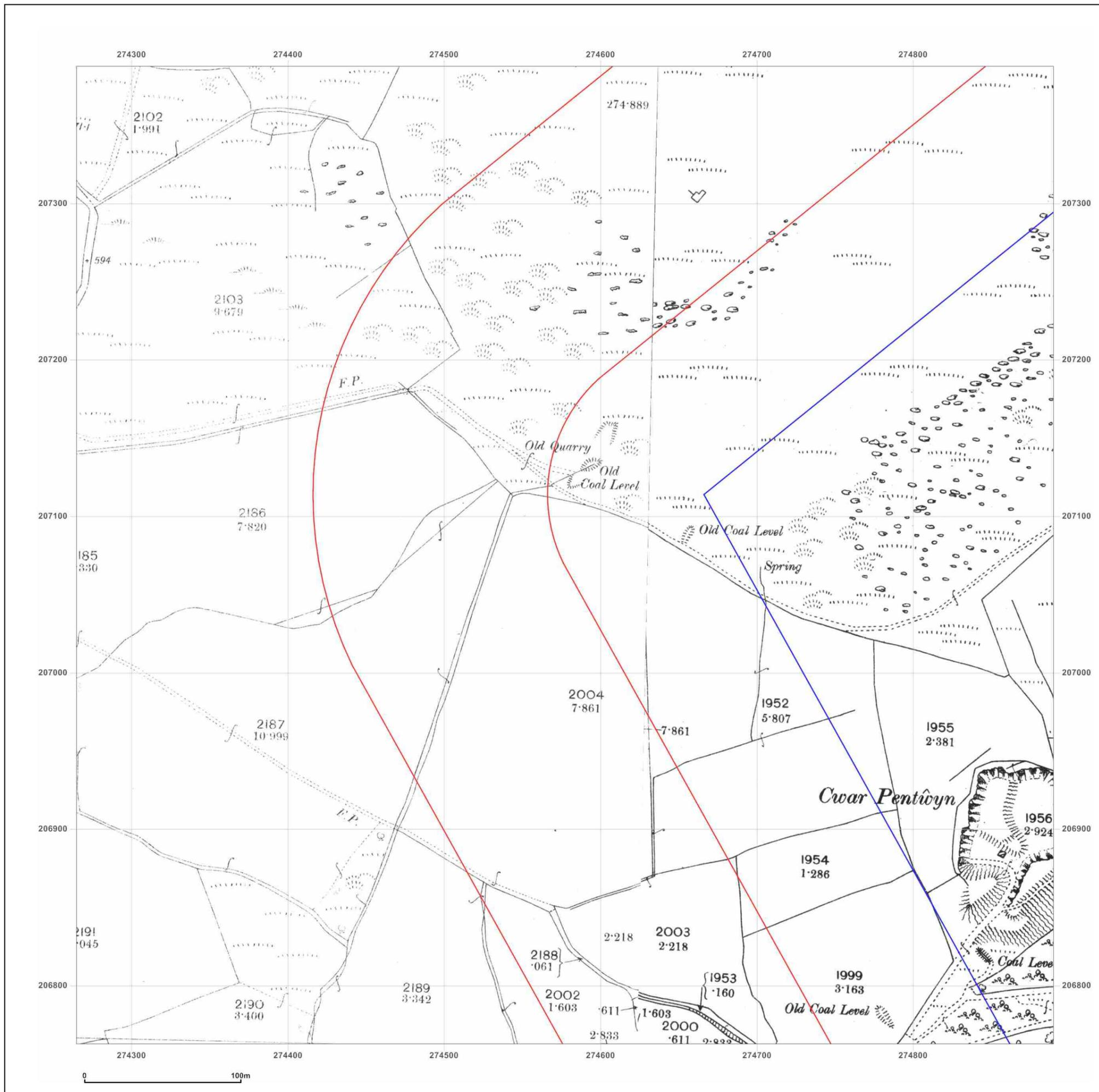


Supplied by:  
<http://www.earthsciencepartnership.co.uk>  
[enquiries@earthsciencepartnership.com](mailto:enquiries@earthsciencepartnership.com)

© Crown copyright and database rights 2018 Ordnance Survey 100035207

Production date: 30 October 2019

Map legend available at:  
[www.groundsure.com/sites/default/files/groundsure\\_legend.pdf](http://www.groundsure.com/sites/default/files/groundsure_legend.pdf)



Site Details:

GRAIG ROAD, GODRE'R GRAIG,  
SA9 2NY

Client Ref: 7234e02\_Godre\_r\_Graig\_PO8543\_BC  
Report Ref: ESP-6431559\_LS\_1\_2  
Grid Ref: 274577, 207075

Map Name: County Series

Map date: 1918

Scale: 1:2,500


Printed at: 1:2,500



Surveyed 1918  
Revised 1918  
Edition N/A  
Copyright N/A  
Levelled N/A

Surveyed 1918  
Revised 1918  
Edition N/A  
Copyright N/A  
Levelled N/A

Surveyed 1918  
Revised 1918  
Edition N/A  
Copyright N/A  
Levelled N/A



Produced by  
Groundsure Insights  
[www.groundsure.com](http://www.groundsure.com)

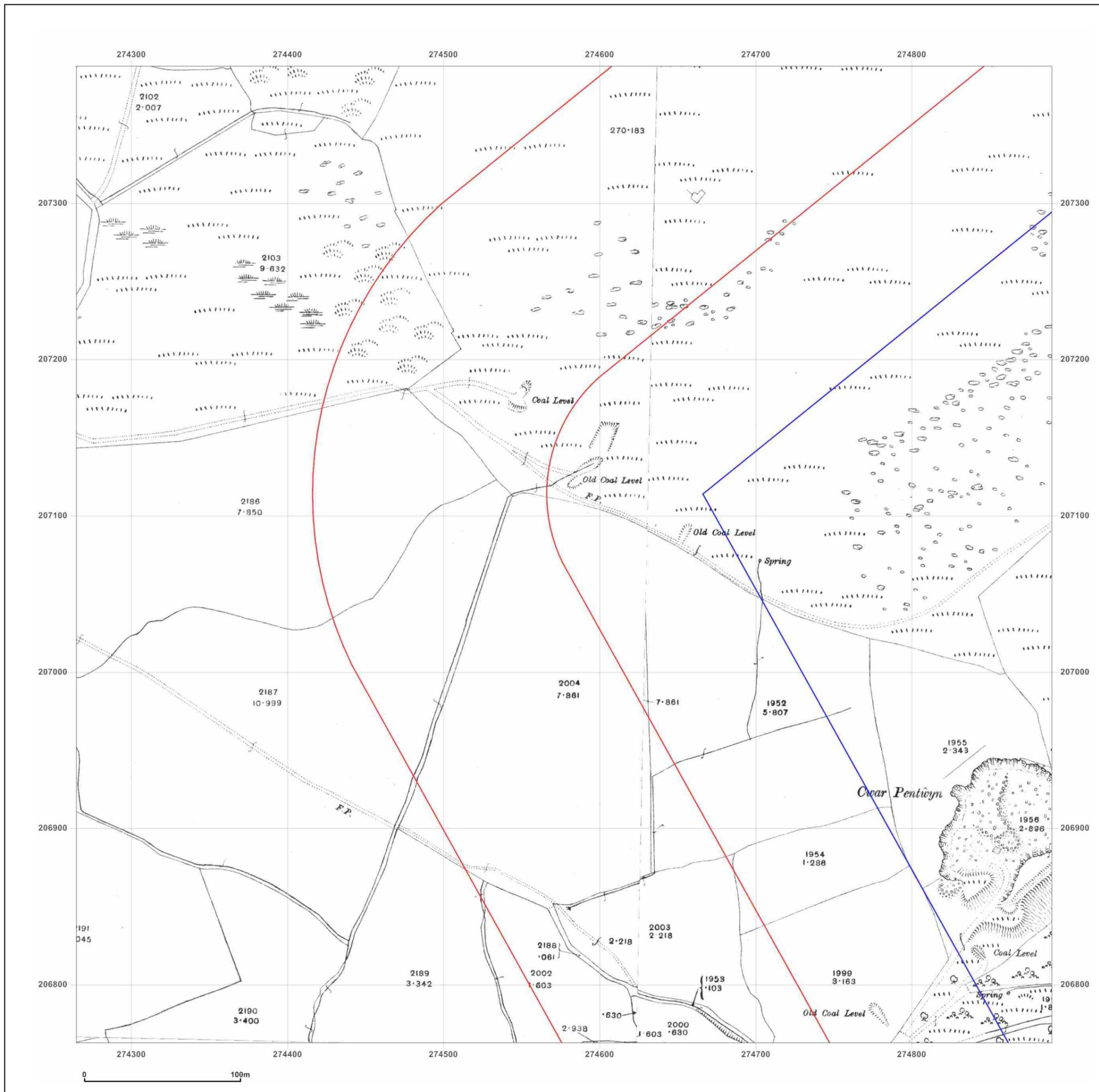


Supplied by:  
<http://www.earthsciencepartnership.co.uk>  
[enquiries@earthsciencepartnership.com](mailto:enquiries@earthsciencepartnership.com)

© Crown copyright and database rights 2018 Ordnance Survey 100035207

Production date: 30 October 2019

Map legend available at:  
[www.groundsure.com/sites/default/files/groundsure\\_legend.pdf](http://www.groundsure.com/sites/default/files/groundsure_legend.pdf)



Site Details:

GRAIG ROAD, GODRE'R GRAIG,  
SA9 2NY

Client Ref: 7234e02\_Godre\_r\_Graig\_PO8543\_BC  
Report Ref: ESP-6431559\_LS\_1\_2  
Grid Ref: 274577, 207075

Map Name: National Grid

Map date: 1960

Scale: 1:2,500

Printed at: 1:2,500



Surveyed 1960  
Revised 1960  
Edition N/A  
Copyright 1962  
Levelled 1956

Surveyed 1960  
Revised 1960  
Edition N/A  
Copyright 1962  
Levelled 1956



Produced by  
Groundsure Insights  
[www.groundsure.com](http://www.groundsure.com)

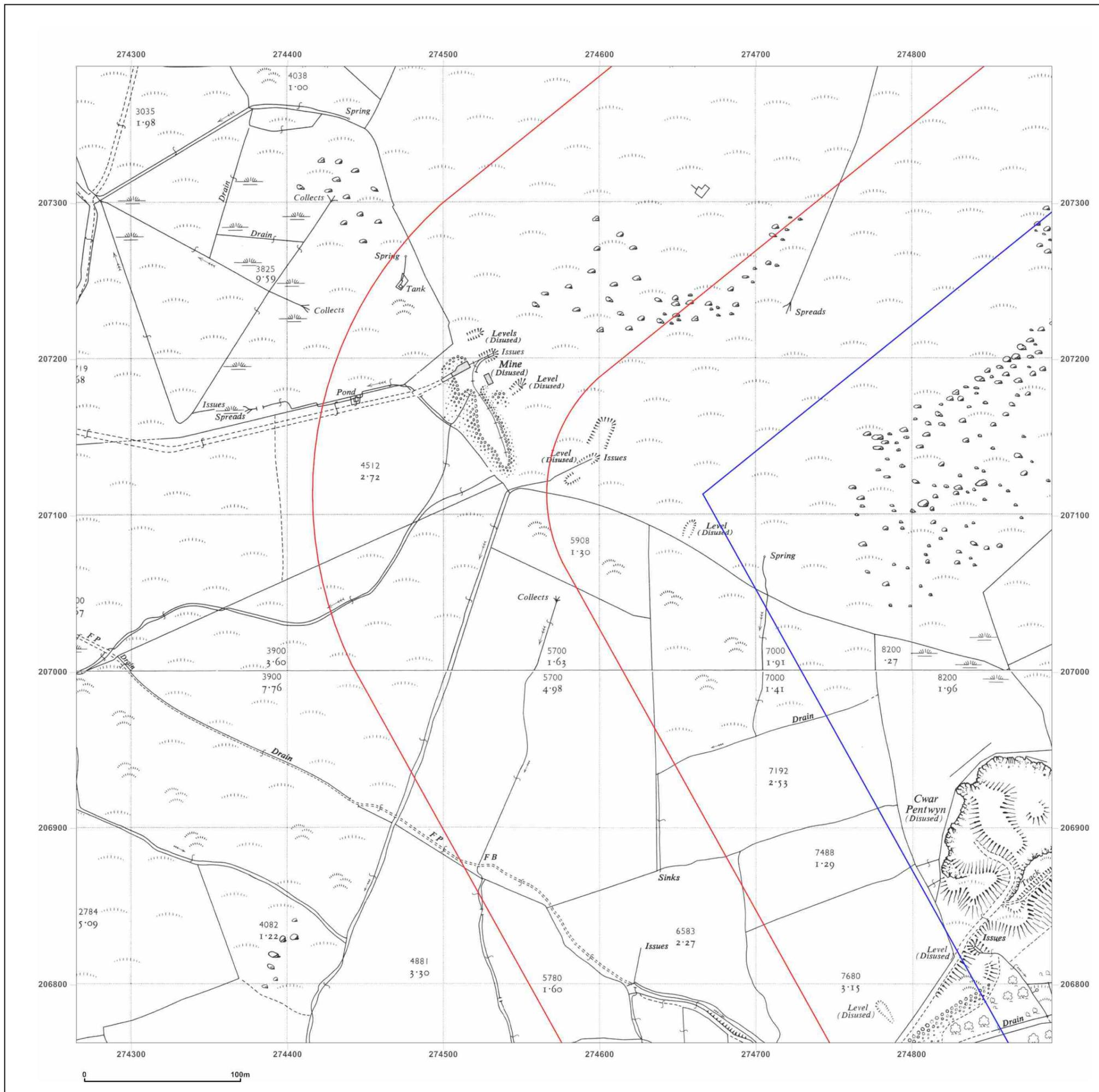


Supplied by:  
<http://www.earthsciencepartnership.co.uk>  
[enquiries@earthsciencepartnership.com](mailto:enquiries@earthsciencepartnership.com)

© Crown copyright and database rights 2018 Ordnance Survey 100035207

Production date: 30 October 2019

Map legend available at:  
[www.groundsure.com/sites/default/files/groundsure\\_legend.pdf](http://www.groundsure.com/sites/default/files/groundsure_legend.pdf)



**Site Details:**

GRAIG ROAD, GODRE'R GRAIG,  
SA9 2NY

**Client Ref:** 7234e02\_Godre\_r\_Graig\_PO8543\_BC  
**Report Ref:** ESP-6431559\_LS\_1\_2  
**Grid Ref:** 274577, 207075

**Map Name:** National Grid


**Map date:** 1962

**Scale:** 1:2,500

**Printed at:** 1:2,500



Surveyed N/A  
Revised N/A  
Edition N/A  
Copyright N/A  
Levelled N/A



Produced by  
Groundsure Insights  
[www.groundsure.com](http://www.groundsure.com)

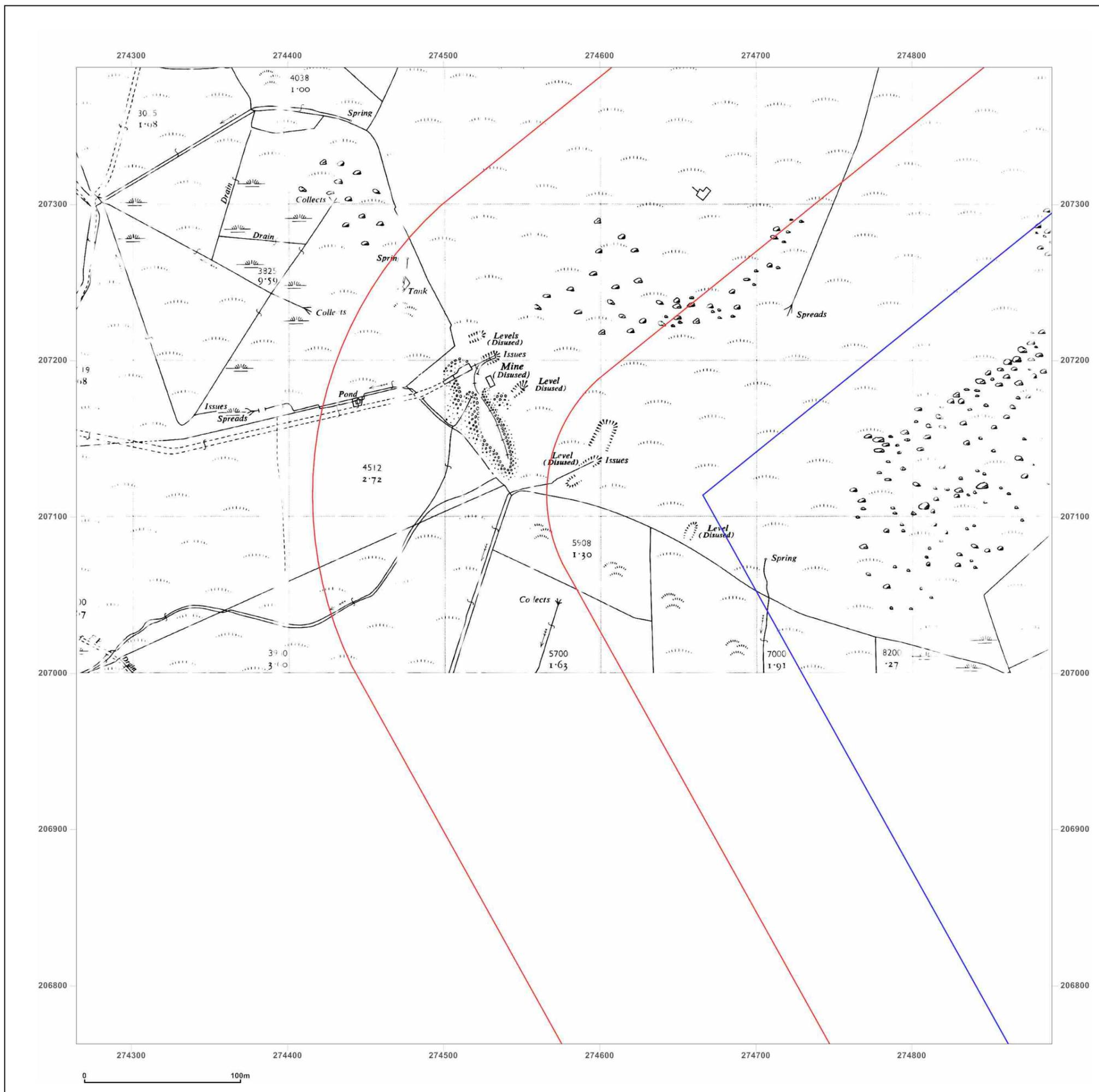


Supplied by:  
<http://www.earthsciencepartnership.co.uk>  
[enquiries@earthsciencepartnership.com](mailto:enquiries@earthsciencepartnership.com)

© Crown copyright and database rights 2018 Ordnance Survey 100035207

Production date: 30 October 2019

Map legend available at:  
[www.groundsure.com/sites/default/files/groundsure\\_legend.pdf](http://www.groundsure.com/sites/default/files/groundsure_legend.pdf)



**Site Details:**

GRAIG ROAD, GODRE'R GRAIG,  
SA9 2NY

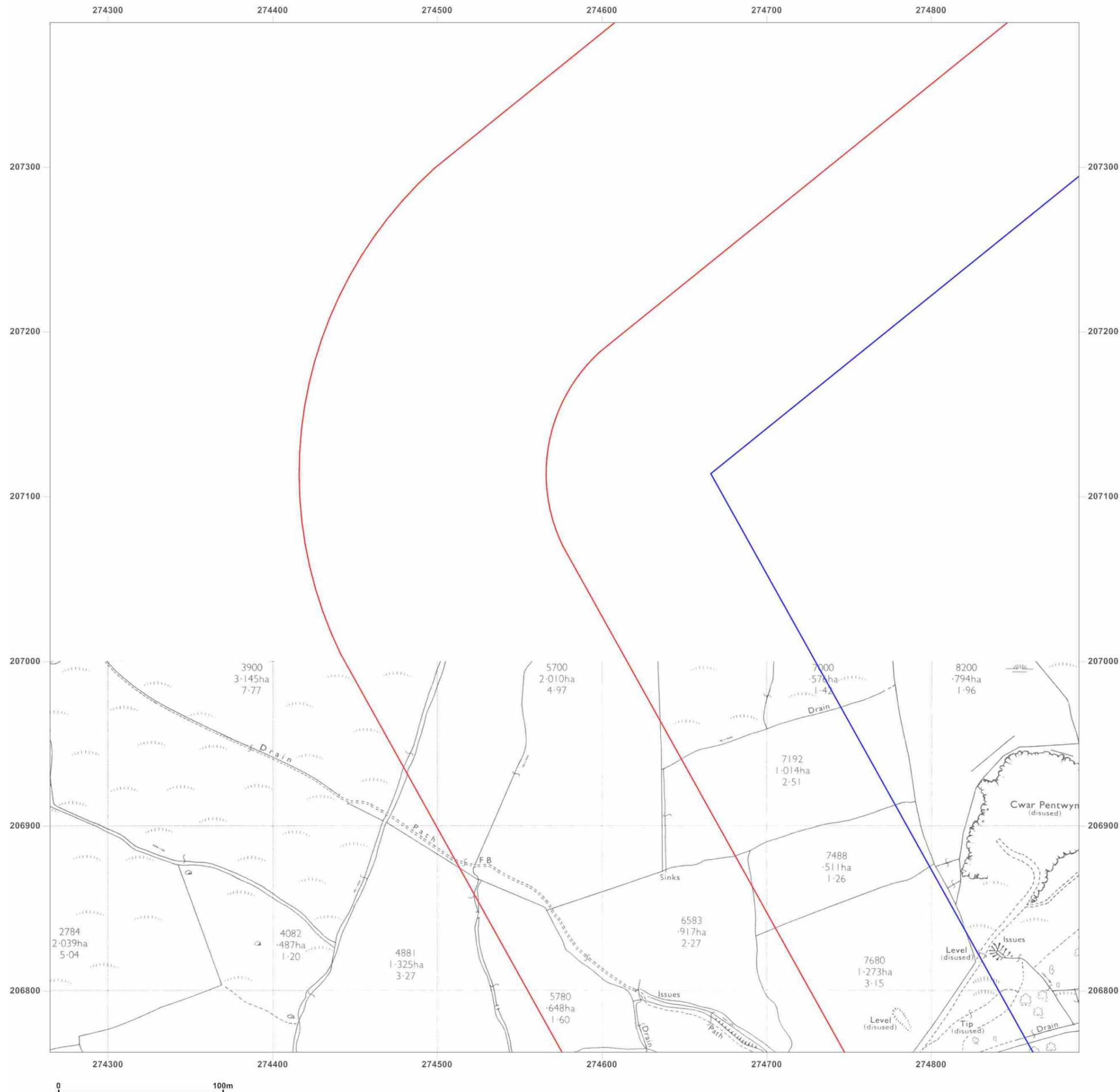
**Client Ref:** 7234e02\_Godre\_r\_Graig\_PO8543\_BC  
**Report Ref:** ESP-6431559\_LS\_1\_2  
**Grid Ref:** 274577, 207075

**Map Name:** National Grid

**Map date:** 1971

**Scale:** 1:2,500

**Printed at:** 1:2,500



Surveyed 1971  
Revised 1971  
Edition N/A  
Copyright 1972  
Levelled 1963



Produced by  
Groundsure Insights  
[www.groundsure.com](http://www.groundsure.com)



Supplied by:  
<http://www.earthsciencepartnership.co.uk>  
[enquiries@earthsciencepartnership.com](mailto:enquiries@earthsciencepartnership.com)

© Crown copyright and database rights 2018 Ordnance Survey 100035207

Production date: 30 October 2019

Map legend available at:  
[www.groundsure.com/sites/default/files/groundsure\\_legend.pdf](http://www.groundsure.com/sites/default/files/groundsure_legend.pdf)

**Site Details:**

GRAIG ROAD, GODRE'R GRAIG,  
SA9 2NY


**Client Ref:** 7234e02\_Godre\_r\_Graig\_PO8543\_BC  
**Report Ref:** ESP-6431559\_LS\_1\_2  
**Grid Ref:** 274577, 207075

**Map Name:** National Grid

**Map date:** 1972

**Scale:** 1:2,500

**Printed at:** 1:2,500



Surveyed N/A  
Revised N/A  
Edition N/A  
Copyright N/A  
Levelled N/A



Produced by  
Groundsure Insights  
[www.groundsure.com](http://www.groundsure.com)

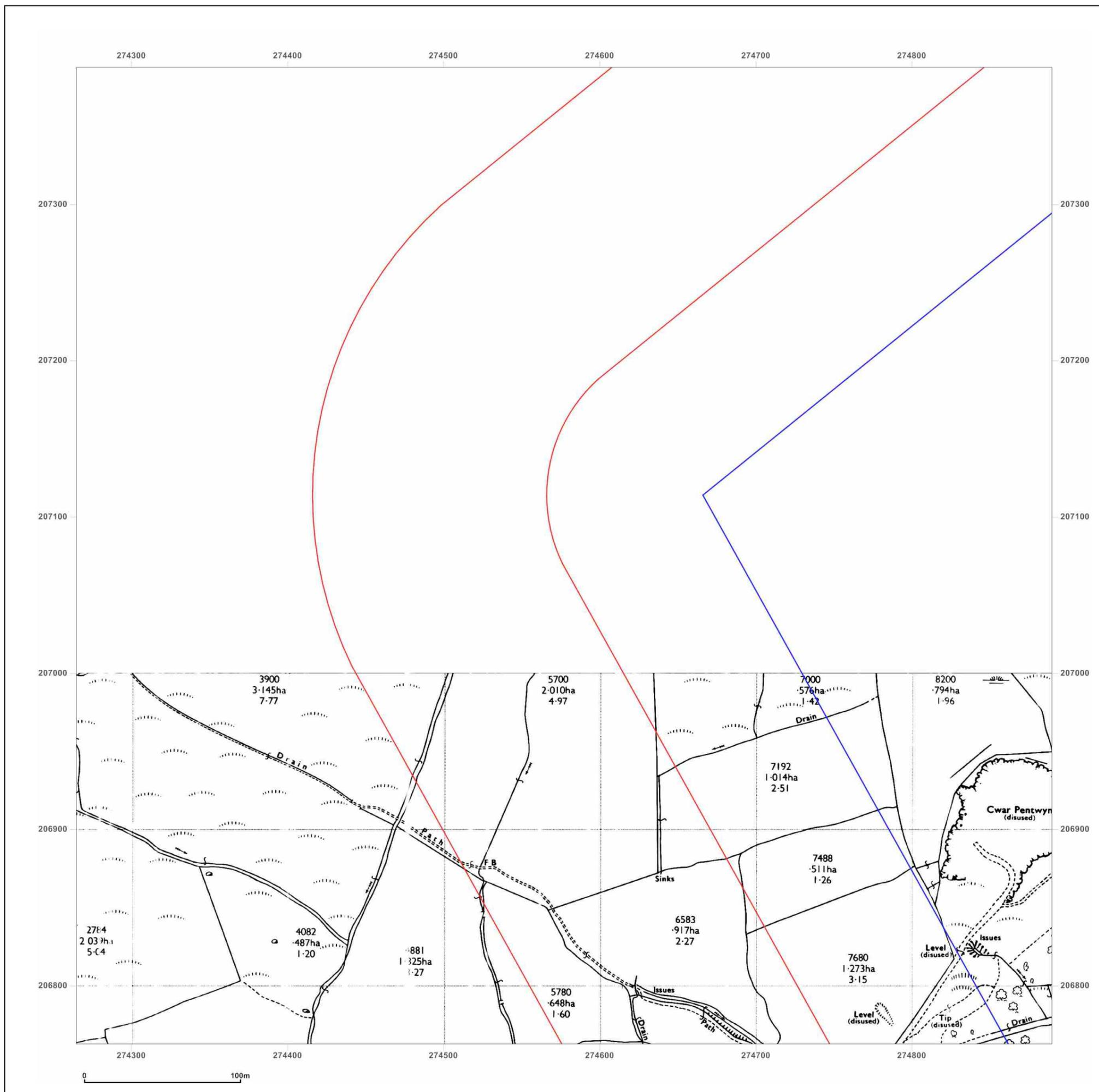


Supplied by:  
<http://www.earthsciencepartnership.co.uk>  
[enquiries@earthsciencepartnership.com](mailto:enquiries@earthsciencepartnership.com)

© Crown copyright and database rights 2018 Ordnance Survey 100035207

Production date: 30 October 2019

Map legend available at:  
[www.groundsure.com/sites/default/files/groundsure\\_legend.pdf](http://www.groundsure.com/sites/default/files/groundsure_legend.pdf)



Site Details:

GRAIG ROAD, GODRE'R GRAIG,  
SA9 2NY

Client Ref: 7234e02\_Godre\_r\_Graig\_PO8543\_BC  
Report Ref: ESP-6431559\_LS\_1\_2  
Grid Ref: 274577, 207075

Map Name: National Grid


Map date: 1986

Scale: 1:2,500

Printed at: 1:2,500



Surveyed 1962  
Revised 1986  
Edition N/A  
Copyright 1986  
Levelled 1962



Produced by  
Groundsure Insights  
[www.groundsure.com](http://www.groundsure.com)

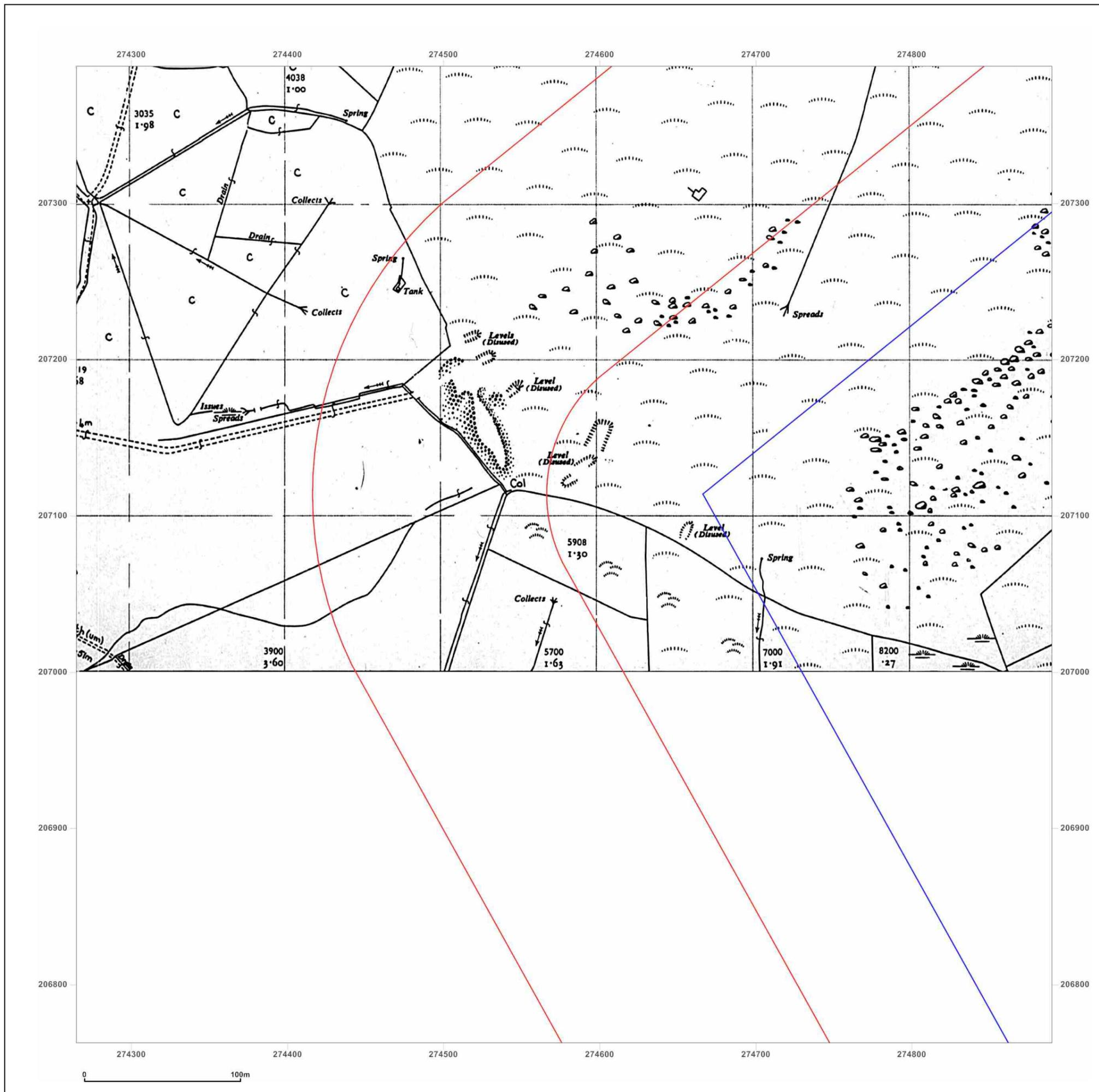


Supplied by:  
<http://www.earthsciencepartnership.co.uk>  
[enquiries@earthsciencepartnership.com](mailto:enquiries@earthsciencepartnership.com)

© Crown copyright and database rights 2018 Ordnance Survey 100035207

Production date: 30 October 2019

Map legend available at:  
[www.groundsure.com/sites/default/files/groundsure\\_legend.pdf](http://www.groundsure.com/sites/default/files/groundsure_legend.pdf)



**Site Details:**

GRAIG ROAD, GODRE'R GRAIG,  
SA9 2NY

**Client Ref:** 7234e02\_Godre\_r\_Graig\_PO8543\_BC  
**Report Ref:** ESP-6431559\_LS\_1\_2  
**Grid Ref:** 274577, 207075

**Map Name:** National Grid


**Map date:** 1986

**Scale:** 1:2,500

**Printed at:** 1:2,500



Surveyed N/A  
Revised N/A  
Edition N/A  
Copyright N/A  
Levelled N/A



Produced by  
Groundsure Insights  
[www.groundsure.com](http://www.groundsure.com)

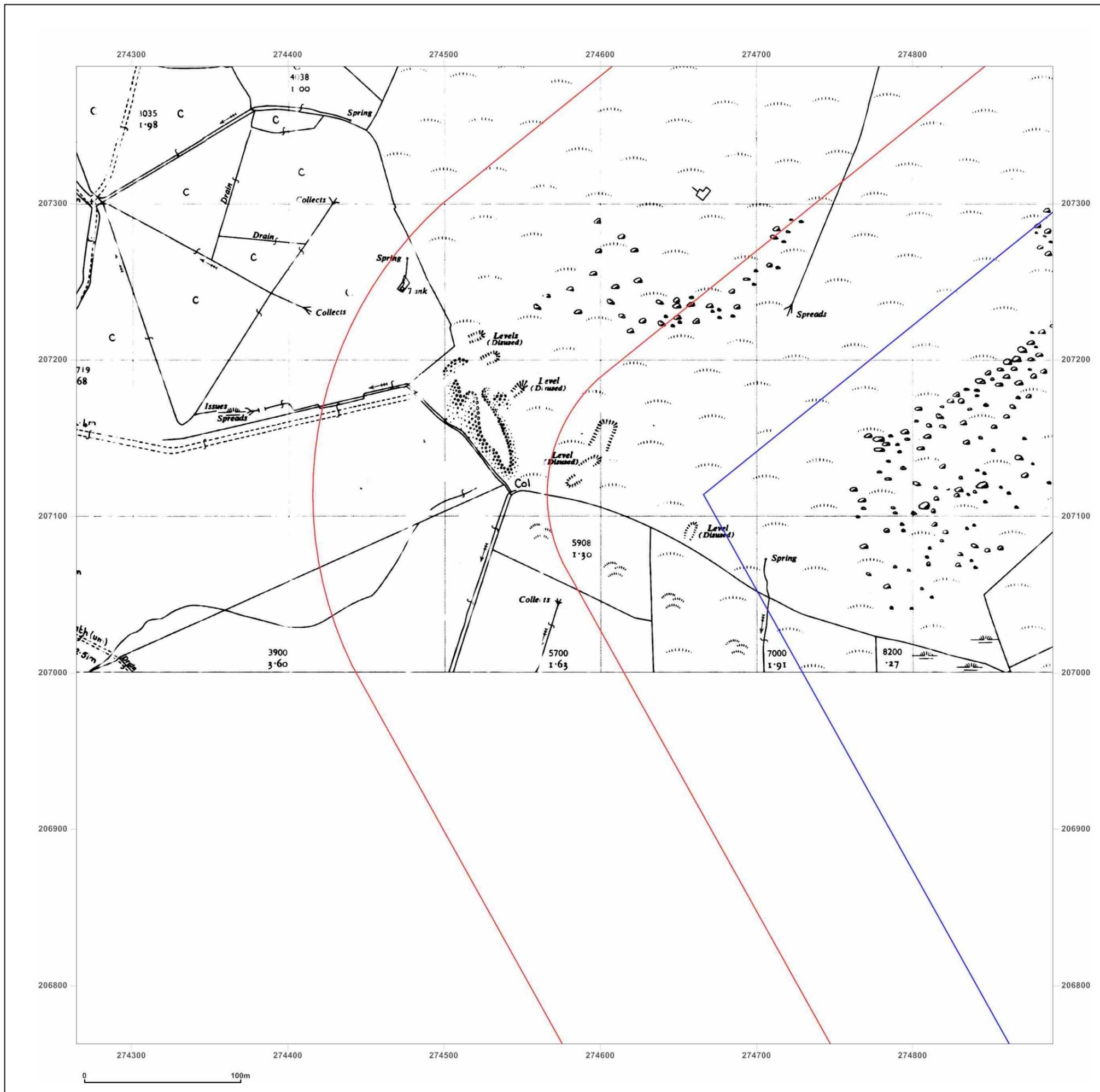


Supplied by:  
<http://www.earthsciencepartnership.co.uk>  
[enquiries@earthsciencepartnership.com](mailto:enquiries@earthsciencepartnership.com)

© Crown copyright and database rights 2018 Ordnance Survey 100035207

**Production date:** 30 October 2019

Map legend available at:  
[www.groundsure.com/sites/default/files/groundsure\\_legend.pdf](http://www.groundsure.com/sites/default/files/groundsure_legend.pdf)



### Site Details:

GRAIG ROAD, GODRE'R GRAIG,  
SA9 2NY

**Client Ref:** 7234e02\_Godre\_r\_Graig\_PO8543\_BC  
**Report Ref:** ESP-6431559\_LS\_1\_2  
**Grid Ref:** 274577, 207075

**Map Name:** National Grid

**Map date:** 1993

**Scale:** 1:2,500

**Printed at:** 1:2,500



Surveyed 1993  
Revised N/A  
Edition N/A  
Copyright 1993  
Levelled N/A

Surveyed 1993  
Revised N/A  
Edition N/A  
Copyright 1993  
Levelled N/A



Produced by  
Groundsure Insights  
[www.groundsure.com](http://www.groundsure.com)



Supplied by:  
<http://www.earthsciencepartnership.co.uk>  
[enquiries@earthsciencepartnership.com](mailto:enquiries@earthsciencepartnership.com)

© Crown copyright and database rights 2018 Ordnance Survey 100035207

Production date: 30 October 2019

Map legend available at:  
[www.groundsure.com/sites/default/files/groundsure\\_legend.pdf](http://www.groundsure.com/sites/default/files/groundsure_legend.pdf)

